NOAA in the Arctic

Building Partnerships to Benefit Society

A Presentation to the Symposium

Impact of an Ice-Diminishing Arctic on Naval and Maritime Operations

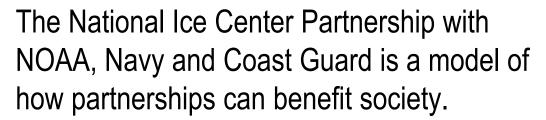




Scott C. Rayder NOAA Chief of Staff July 10, 2007

NOAA's Partnership with National Ice Center

NOAA is proud to be a partner with the National Ice Center for its 30 years of operation.



NOAA is pleased to host the headquarters of the National Ice Center at the new NOAA Satellite Operation Facility in Suitland, Maryland.











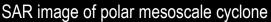
NOAA's Work in the Arctic

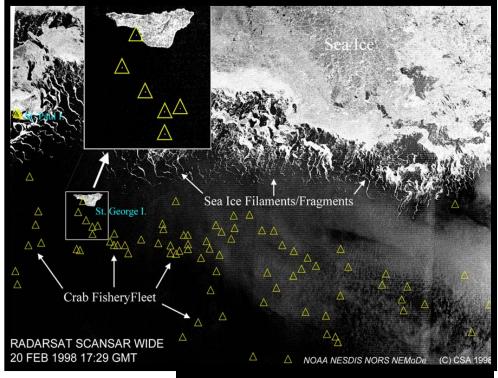


NOAA Satellites and the Arctic

Synthetic Aperture Radar (SAR) Imagery provided by the Canadian Space Agency and processed by NOAA's Satellite and Information Service is used by NWS Anchorage Forecast Office to create products for safety of fisheries, marine transportation, and low-flying aircraft







Sea Ice Edge And Snow Crab Fishery Fleet



Climate Monitoring in the Arctic

Barrow Global Climate Change Research Facility









NOAA Research in the Arctic





Mooring Site in Bering Sea

Arctic species and their food supply in Alaska are threatened from loss of ice/snow by 2040





NOAA and Transportation

